Images from Galapagos: University of Cambridge & Quito joint expedition June 2017



© Sally A Gibson

Isla Santa Cruz



Puerto Ayora



Tortuga Playa



Charles Darwin Foundation, Puerto Ayora





48 hr quarantine for field kit















El Capitan Lenin Cruz


Isla Floreana







Punta Cormorant






Post Office Bay

Basalt hosted xenoliths











Pajas & Alayeri cones, Floreana




Isla Floreana


















En route to Volcan Wolf, Isabela











Volcan Wolf, Isabela







At the Equator





Mapping & collecting a'a flows on V. Wolf









Early morning fumarole activity @ V. Wolf







Volcan Wolf





Cape Marshall







Cape Marshall









On board Pirata








V. Sierra Negra 2005 fissure eruption







V. Sierra Negra






Volcan Sierra Negra





Puerto Villamil, Isabela











Speedboat to Puerto Ayora




Preparing rock samples for export permits at CDF





Galapagos National Park HQ, Santa Cruz















Santa Cruz

Fieldwork in Galapagos was undertaken in collaboration with the Charles Darwin Foundation and the Galapagos National Park authorities. Their assistance is gratefully acknowledged.

Funding for fieldwork was provided by the Geological Society of London, Mineralogical Society of Gt Britain & Ireland, Christs College (Cambridge) and NERC